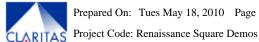
## **Pop-Facts: Demographic Quick Facts Report**

Radius 1: 420 MAIN ST, SPOTSWOOD, NJ 08884-1702, aggregate Radius 2: 420 MAIN ST, SPOTSWOOD, NJ 08884-1702, aggregate Radius 3: 420 MAIN ST, SPOTSWOOD, NJ 08884-1702, aggregate

Description	0.00 - 1.00 mi Radius 1	les %	0.00 - 2.00 mi <i>Radius 2</i>	les %	0.00 - 3.00 mil Radius 3	es %
Population						
2014 Projection	8,744		38,226		74,228	
2009 Estimate	8,492		36,845		71,287	
2000 Census	8,053		34,227		65,585	
1990 Census	7,908		32,332		57,787	
Growth 1990 - 2000	1.83%		5.86%		13.49%	
Households						
2014 Projection	3,294		13,304		25,919	
2009 Estimate	3,183		12,765		24,801	
2000 Census	3,008		11,817		22,761	
1990 Census	2,765		10,577		19,273	
Growth 1990 - 2000	8.79%		11.72%		18.10%	
2009 Est. Population by Single Classification Race	8,492.00		36,845.00		71,287.00	
White Alone	7,718	90.89	31,310	84.98	53,915	75.63
Black or African American Alone	205	2.41	974	2.64	3,626	5.09
American Indian and Alaska Native Alone	6	0.07	58	0.16	99	0.14
Asian Alone	384	4.52	3,361	9.12	10,808	15.16
Native Hawaiian and Other Pacific Islander Alone	2	0.02	20	0.05		0.08
Some Other Race Alone	73	0.86	454	1.23		1.66
Two or More Races	105	1.24	668	1.81	1,602	2.25
2009 Est. Population Hispanic or Latino	8,492.00		36,845.00		71,287.00	
Hispanic or Latino	525	6.18	2,307	6.26	4,837	6.79
Not Hispanic or Latino	7,967	93.82	34,538	93.74	66,451	93.22
2009 Tenure of Occupied Housing Units	3,183.00		12,765.00		24,801.00	
Owner Occupied	2,571	80.77	11,139	87.26	20,007	80.67
Renter Occupied	613	19.26	1,626	12.74	4,794	19.33
2009 Average Household Size	2.67		2.87		2.85	

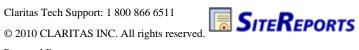


Project Code: Renaissance Square Demos

Prepared For:

Prepared By:

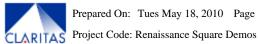
Of 3



## **Pop-Facts: Demographic Quick Facts Report**

Radius 1: 420 MAIN ST, SPOTSWOOD, NJ 08884-1702, aggregate Radius 2: 420 MAIN ST, SPOTSWOOD, NJ 08884-1702, aggregate Radius 3: 420 MAIN ST, SPOTSWOOD, NJ 08884-1702, aggregate

Description	0.00 - 1.00 miles  **Radius 1 %**		0.00 - 2.00 miles <i>Radius 2</i> %		0.00 - 3.00 miles  **Radius 3 %**	
2009 Est. Households by Household Income	3,183.00	,,	12,765.00	,,	24,801.00	70
Income Less than \$15,000	242	7.60	615	4.82	1,127	4.54
Income \$15,000 - \$24,999	267	8.39	700	5.48	1,216	4.90
Income \$25,000 - \$34,999	199	6.25	668	5.23	1,469	5.92
Income \$35,000 - \$49,999	354	11.12	1,253	9.82	2,480	10.00
Income \$50,000 - \$74,999	550	17.28	2,155	16.88	4,478	18.06
Income \$75,000 - \$99,999	502	15.77	2,165	16.96	4,147	16.72
Income \$100,000 - \$149,999	737	23.15	3,297	25.83	5,894	23.77
Income \$150,000 - \$249,999	294	9.24	1,605	12.57	3,219	12.98
Income \$250,000 - \$499,999	34	1.07	241	1.89	596	2.40
Income \$500,000 and over	5	0.16	65	0.51	175	0.71
2009 Est. Average Household Income	84,285.67		97,945.92		99,868.85	
2009 Est. Median Household Income	74,069.87		86,443.91		84,830.04	
2009 Est. Per Capita Income	31,597.05		34,055.28		34,850.51	




Project Code: Renaissance Square Demos

Prepared For:

Prepared By:

Of 3



## **Pop-Facts: Demographic Quick Facts Report**

**Appendix: Area Listing** 

Type: Radius 1	Reporting Detail: Aggregate	Reporting Level: Block Group
Radius Definition:		
420 MAIN ST		Latitude/Longitude 40.393893 -74.386880
SPOTSWOOD, NJ 08884-1702		Radius 0.00 - 1.00
Area Name:		
Type: Radius 2	Reporting Detail: Aggregate	Reporting Level: Block Group
Radius Definition:		
420 MAIN ST		Latitude/Longitude 40.393893 -74.386880
SPOTSWOOD, NJ 08884-1702		Radius 0.00 - 2.00
Area Name:		

Reporting Detail: Aggregate

**Project Information:** 

**Radius Definition:** 

Type: Radius 3

420 MAIN ST

Site: 1

Area Name:

**Order Number: 968841474** 

SPOTSWOOD, NJ 08884-1702



Prepared On: Tues May 18, 2010 Page Project Code: Renaissance Square Demos

Prepared For:

Claritas Tech Support: 1 800 866 6511

© 2010 CLARITAS INC. All rights reserved.

Reporting Level: Block Group

Latitude/Longitude 40.393893

0.00

Radius

Prepared By:

Of 3



-74.386880

- 3.00